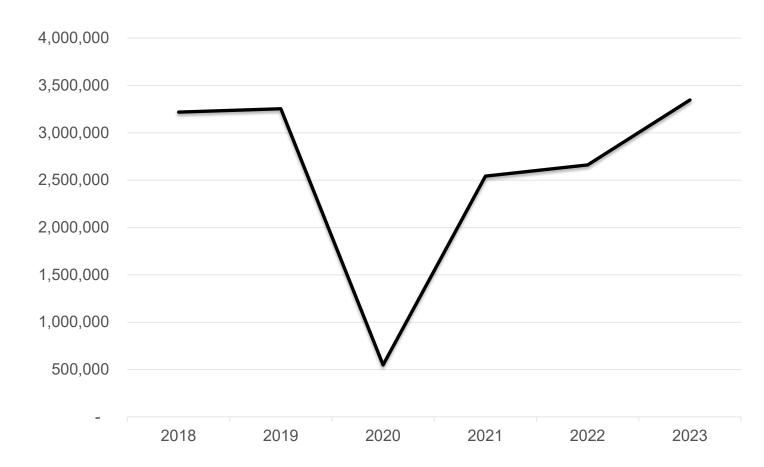
Upcoming Transit Changes

Spring/Fall 2024 & Beyond



Fall Ridership Comparisons

- 2018
 - 3,218,791
- 2019
 - 3,253,980
- 2020
 - 549,371
- 2021
 - 2,543,485
- 2022
 - 2,661,433
- 2023
 - **-** 3,300,000*





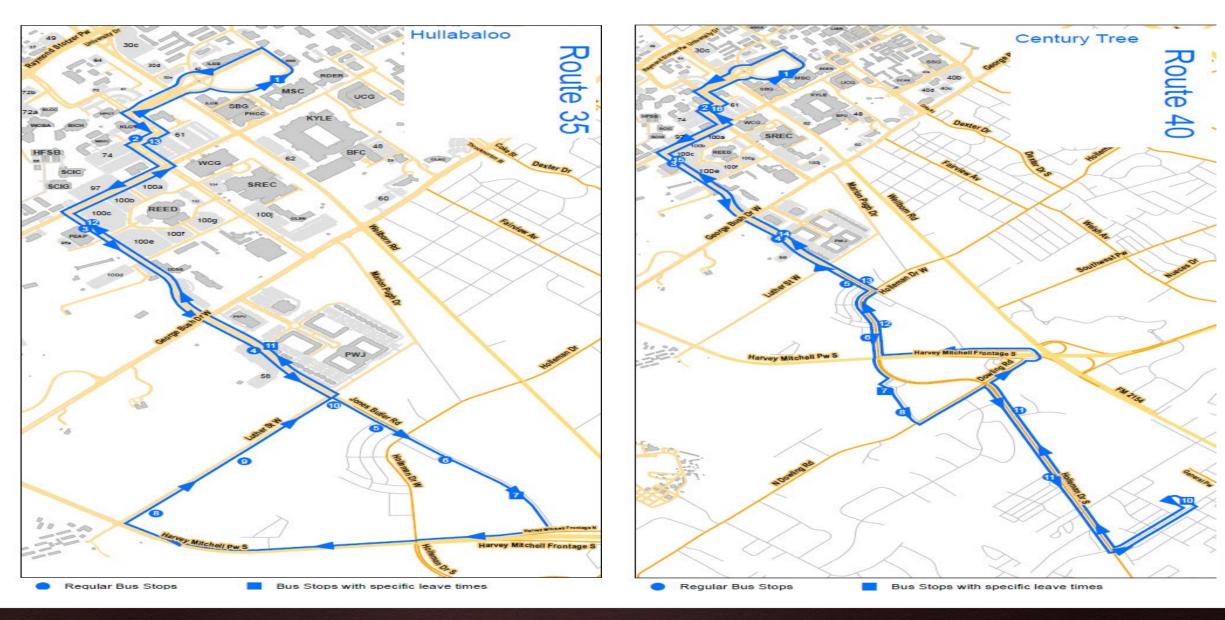
Upcoming Construction Impacts

- FM 2818
 - Routes 35 & 40
- Luther Street
 - Route 36
- Lincoln Avenue
 - Route 12
- Deacon Drive
 - Route 34





Current Routes 35 & 40

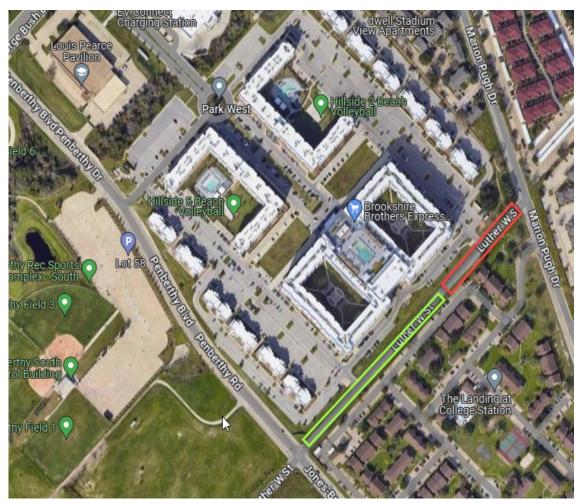


New Routes 35 & 40



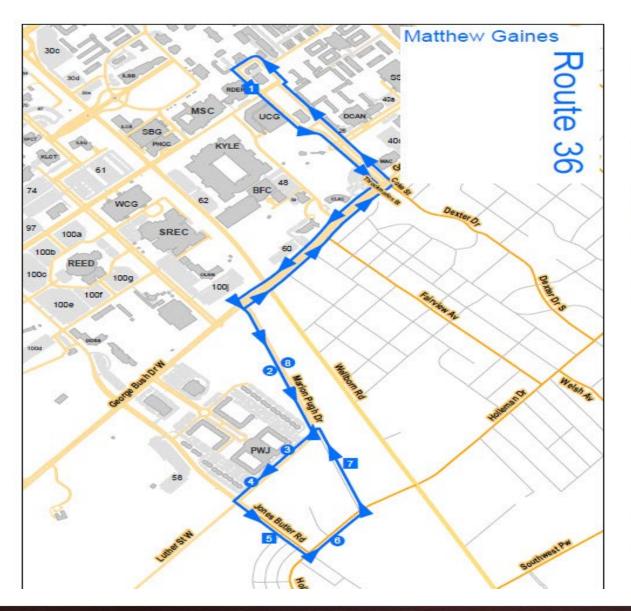
Luther Street

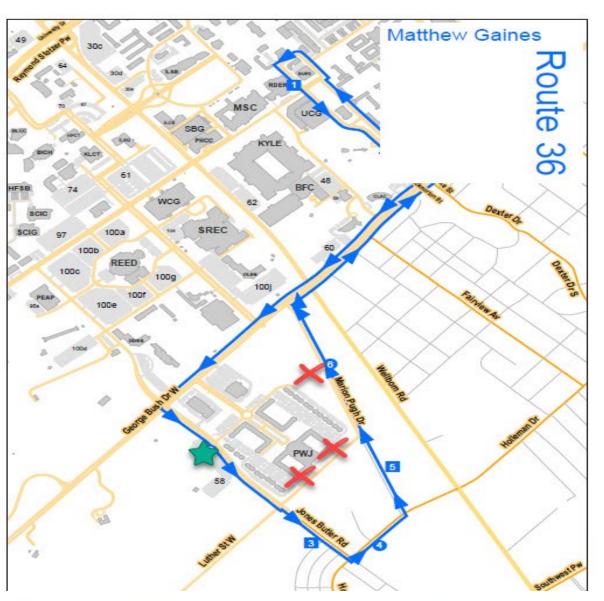
- Full closure of Luther Street between Marion Pugh & Jones Butler
- Scheduled to begin sometime after the Fall 23 semester ends and will last about 300 days





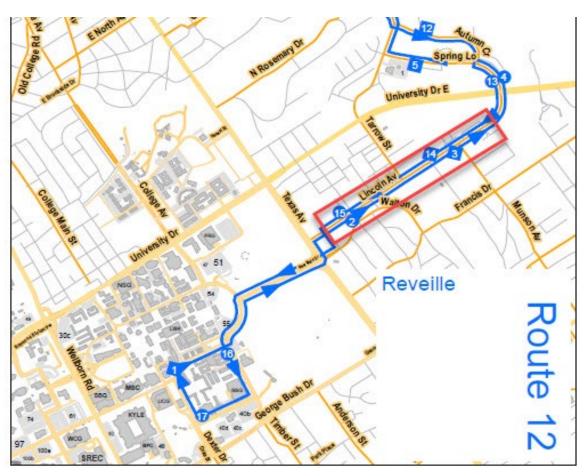
Route 36 Current vs New





Lincoln Avenue Rehab

- Various phases will impact Route 12 on Lincoln Avenue from Texas to University
- Scheduled to begin end of January / beginning of February '24
- Requires temporary stop closures, but will be able to service Lincoln Avenue throughout the project





Deacon Drive Railroad Crossing

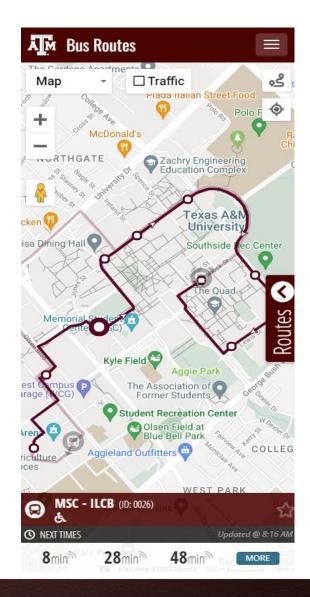
- Scheduled to open the week of January 8, 2024
- Cain Road Crossing will close at this same time
- Transit will evaluate Route 34 and decide on routing for Spring 2024 or Fall 2024





MyRide

- New software launching in Spring to replace the current BusRoutes webpage
- Provides much more information to riders
 - Service Interruptions
 - Trip Planning





Fall 2024

- Daily service hours~800 hrs/day
- Add 5th bus to Routes 35 and 36 all day
 - 9 additional service hours per day
- Extra buses for first 4 weeks
 - Routes 08, 15, 35, 36, 40
 - 48 additional service hours per day
- Additional bus on Route 47
 - 12 additional service hours per day

69 additional service hours/day (8.6% increase)

Route	Passengers
<mark>15</mark>	<mark>270,026</mark>
<mark>36</mark>	<mark>264,762</mark>
<mark>35</mark>	<mark>229,722</mark>
<mark>40</mark>	<mark>182,324</mark>
27	175,718
31	163,305
22	86,956
26	80,097
47	57,175
34	52,889



Transit Passenger Survey

- Distributed from May-October 2023
- Targeted passengers that utilize off campus routes
- 4 questions
 - Do you utilize off campus bus routes?
 - Which route(s)?
 - Where is your final destination on the zone map?
 - Where would you like to see additional service?



Transit Passenger Survey cont.

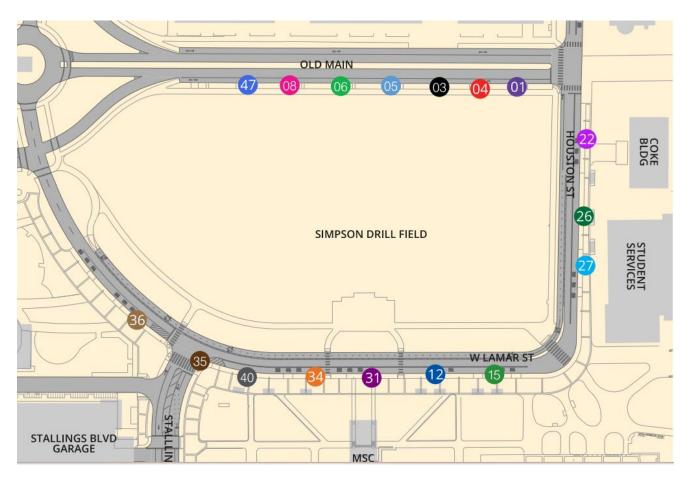
- Over 2000 responses
 - 70% of respondents utilize off campus routes
 - Route 15, 35, and 27 collected the most responses
 - 51% of final destinations were zones 1 (MSC) and 2 (Ross Street)
 - Most requested on campus additional service area was Zachry/Engineering Quad





Solution: MSC Mobility Hub/Fall 2025

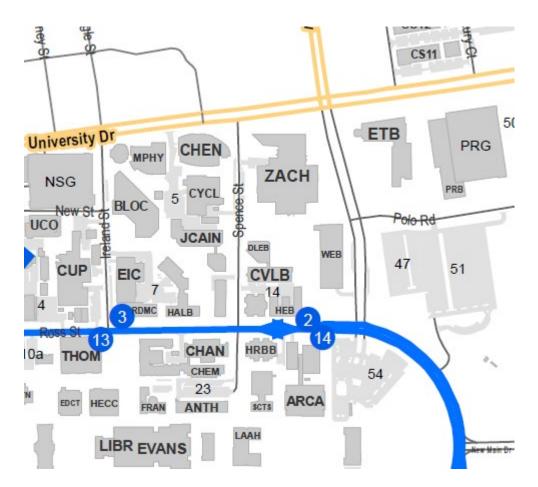
- Centralized mobility hub at the MSC
 - Simple transfers
 - Safer intersections
 - Less interruptions
 - Remove all bus routes from Bush/Wellborn intersection during construction





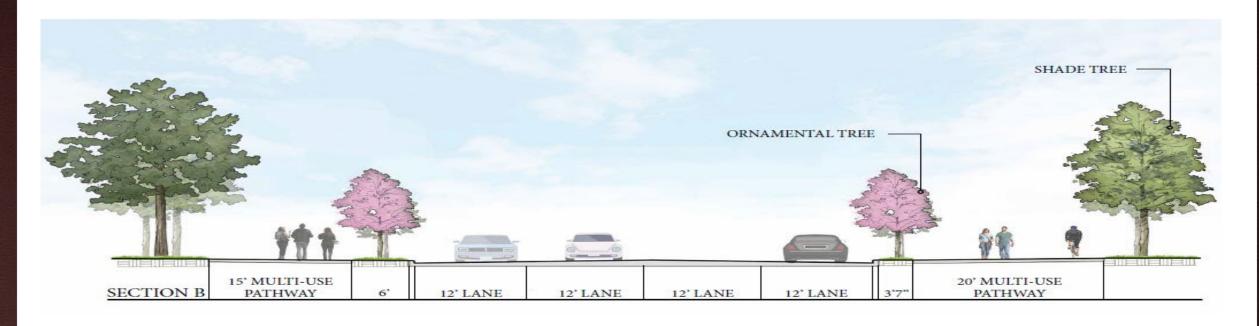
Solution: Ross Street / Engineering Quad

- Additional routes servicing Ross Street / Engineering Quad
 - Direct, frequent service to MSC
- Current Routes: 01, 04, 47 (9 buses)
- Additional Routes: 12, 22, 26, 27 (11 buses)





Solution: Widening Penberthy



- Alleviate traffic from the Bush/Wellborn project
- Entrance to Campus from the South/West



Texas A&M Transit

jtippy@tamu.edu

